
# Aerial photograph of the development

## 發展項目的鳥瞰照片



Location of the Development 發展項目的位置

Adopted from part of the aerial photograph taken by the Survey and Mapping Office of Lands Department at a flying height of 6,900 feet, photo No. E048110C, dated 29 October 2018.

摘錄自地政總署測繪處於2018年10月29日在6,900呎飛行高度拍攝之鳥瞰照片,編號為E048110C。

Survey and Mapping Office, Lands Department, The Government of HKSAR © Copyright reserved reproduction by permission only.

香港特別行政區政府地政總署測繪處◎版權所有,未經許可,不得複製。

### 備註:


- 1. 該鳥瞰照片存於售樓處,於正常辦公時間內供免費查閱。
- 2. 因發展項目的不規則界線引致的技術原因,鳥瞰照片所顯示的範圍多於《一手住宅物業銷售條例》 所要求。

### Notes:

- 1. The aerial photograph is available for free inspection during normal office hours at the sales office.
- 2. Due to technical reasons as a result of the irregular boundary of the Development, the aerial photographs have shown more than the area required under the Residential Properties (First-hand Sales) Ordinance.

# Aerial photograph of the development

## 發展項目的鳥瞰照片



Adopted from part of the aerial photograph taken by the Survey and Mapping Office of Lands Department at a flying height of 6,900 feet, photo No. E055626C, dated 24 January 2019.


摘錄自地政總署測繪處於2019年1月24日在6,900呎飛行高度拍攝之鳥瞰照片,編號為E0055626C。

Survey and Mapping Office, Lands Department, The Government of HKSAR © Copyright reserved reproduction by permission only.

香港特別行政區政府地政總署測繪處©版權所有,未經許可,不得複製。

#### Notes

- 1. The aerial photographs are available for free inspection during normal office hours at the sales office.
- 2. Due to technical reasons as a result of the irregular boundary of the Development, the aerial photographs have shown more than the area required under the Residential Properties (First-hand Sales) Ordinance.



Adopted from part of the aerial photograph taken by the Survey and Mapping Office of Lands Department at a flying height of 6,900 feet, photo No. E055628C, dated 24 January 2019.

摘錄自地政總署測繪處於2019年1月24日在6,900呎飛行高度拍攝之鳥瞰照片,編號為E055628C。

■ Location of the Development 發展項目的位置

#### 備註

- 1. 該鳥瞰照片存於售樓處,於正常辦公時間內供免費查閱。
- 2. 因發展項目的不規則界線引致的技術原因,鳥瞰照片所顯示的範圍多於《一手住宅物業銷售條例》 所要求。